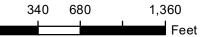


2024 Program Year

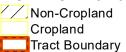
Map Created April 24, 2024

140471



Unless otherwise noted: Shares are 100% operator Crops are non-irrigated Corn = yellow for grain Soybeans = common soybeans for grain Wheat = HRS, HRW = Grain Sunflower = Oil, Non-Oil = Grain Oats and Barley = Spring for grain Rye = for grain Peas = process Alfalfa, Mixed Forage AGM, GMA, IGS = for forage Beans = Dry Edible NAG = for GZ

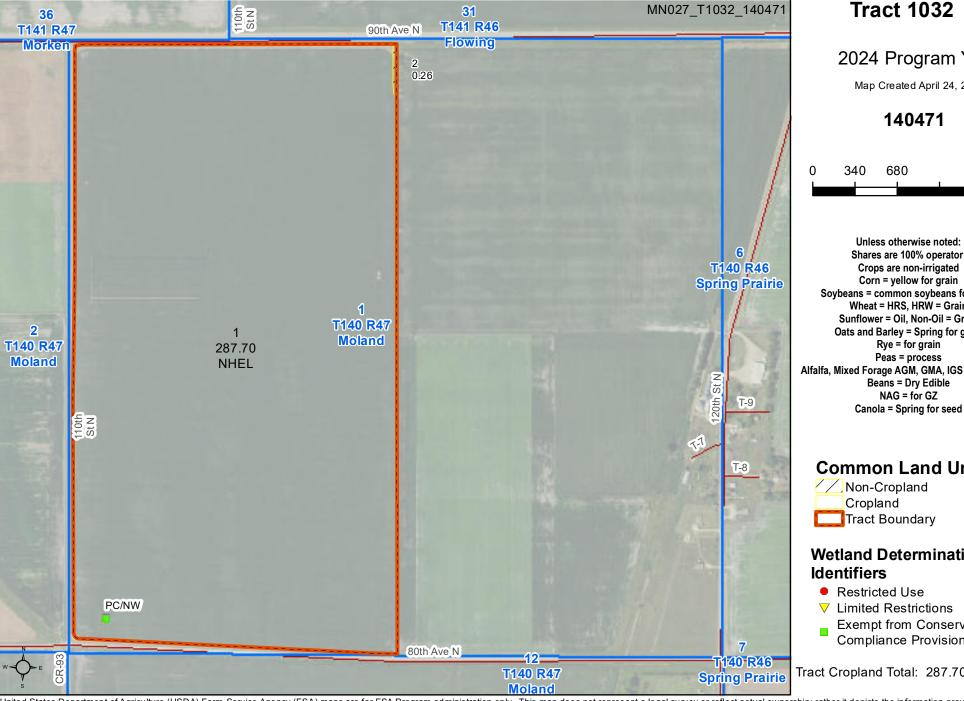
Common Land Unit



Wetland Determination

- **Exempt from Conservation** Compliance Provisions

Tract Cropland Total: 287.70 acres




Farm 881 Tract 1215

2024 Program Year

Map Created April 24, 2024

1404722



Unless otherwise noted: Shares are 100% operator Crops are non-irrigated Corn = yellow for grain Soybeans = common soybeans for grain Wheat = HRS, HRW = Grain Sunflower = Oil, Non-Oil = Grain Oats and Barley = Spring for grain Rye = for grain Peas = process Alfalfa, Mixed Forage AGM, GMA, IGS = for forage Beans = Dry Edible NAG = for GZ

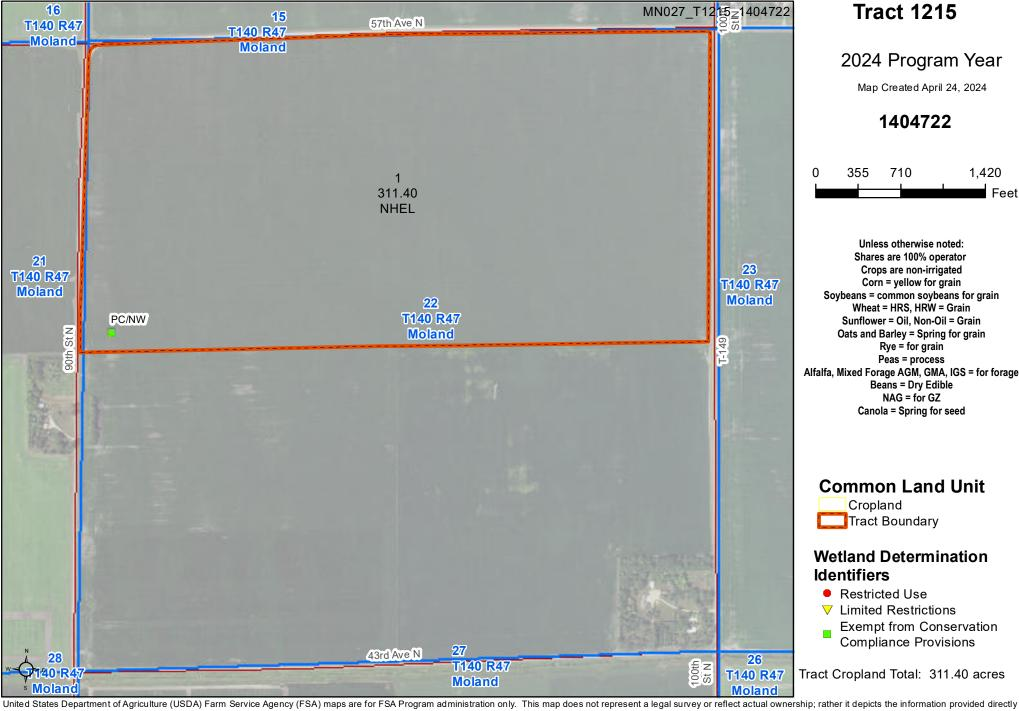
Common Land Unit

Cropland Tract Boundary

Wetland Determination Identifiers

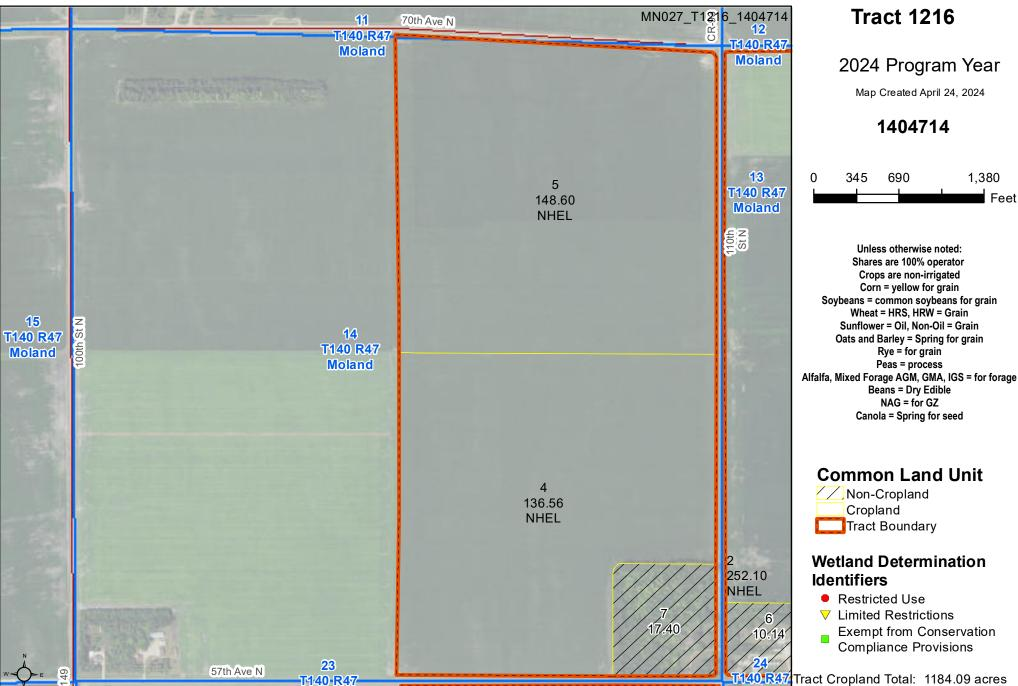
- Restricted Use
- ▼ Limited Restrictions
- **Exempt from Conservation** Compliance Provisions

Tract Cropland Total: 311.40 acres



from the producer and/or National Agricultural Imagery Program (NAIP) imagery. The producer accepts the data 'as is' and assumes all risks associated with its use. USDA-FSA assumes no responsibility for actual or consequential damage incurred as a result of any user's reliance on this data outside FSA Programs. Wetland identifiers do not represent the size, shape, or specific determination of the area. Refer to your original determination (CPA-026 and attached maps) for exact boundaries and determinations or contact USDA Natural Resources Conservation Service (NRCS). This map displays the 2021 NAIP imagery.

Farm 881




United States Department of Agriculture (USDA) Farm Service Agency (FSA) maps are for FSA Program administration only. This map does not represent a legal survey or reflect actual ownership; rather it depicts the information provided directly from the producer and/or National Agricultural Imagery Program (NAIP) imagery. The producer accepts the data 'as is' and assumes all risks associated with its use. USDA-FSA assumes no responsibility for actual or consequential damage incurred as a result of any user's reliance on this data outside FSA Programs. Wetland identifiers do not represent the size, shape, or specific determination of the area. Refer to your original determination (CPA-026 and attached maps) for exact boundaries and determinations or contact USDA Natural Resources Conservation Service (NRCS). This map displays the 2021 NAIP imagery.

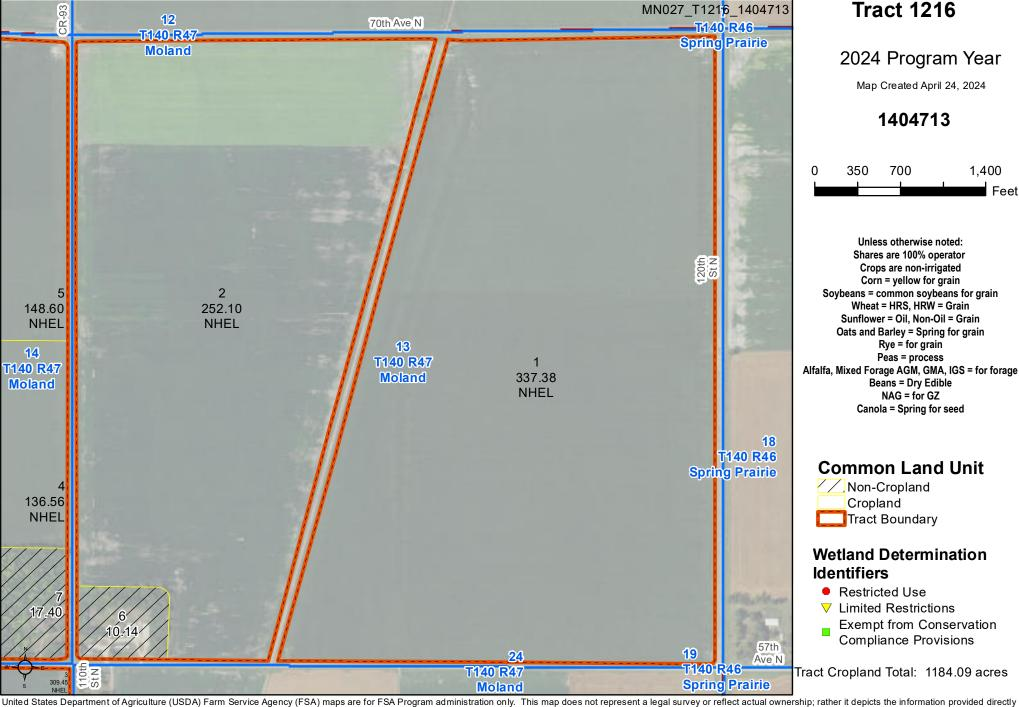
Moland

T140 R47

Moland

Farm 881 Tract 1216





from the producer and/or National Agricultural Imagery Program (NAIP) imagery. The producer accepts the data 'as is' and assumes all risks associated with its use. USDA-FSA assumes no responsibility for actual or consequential damage incurred as a result of any user's reliance on this data outside FSA Programs. Wetland identifiers do not represent the size, shape, or specific determination of the area. Refer to your original determination (CPA-026 and attached maps) for exact boundaries and determinations or contact USDA Natural Resources Conservation Service (NRCS). This map displays the 2021 NAIP imagery.

Farm 881 Tract 1216



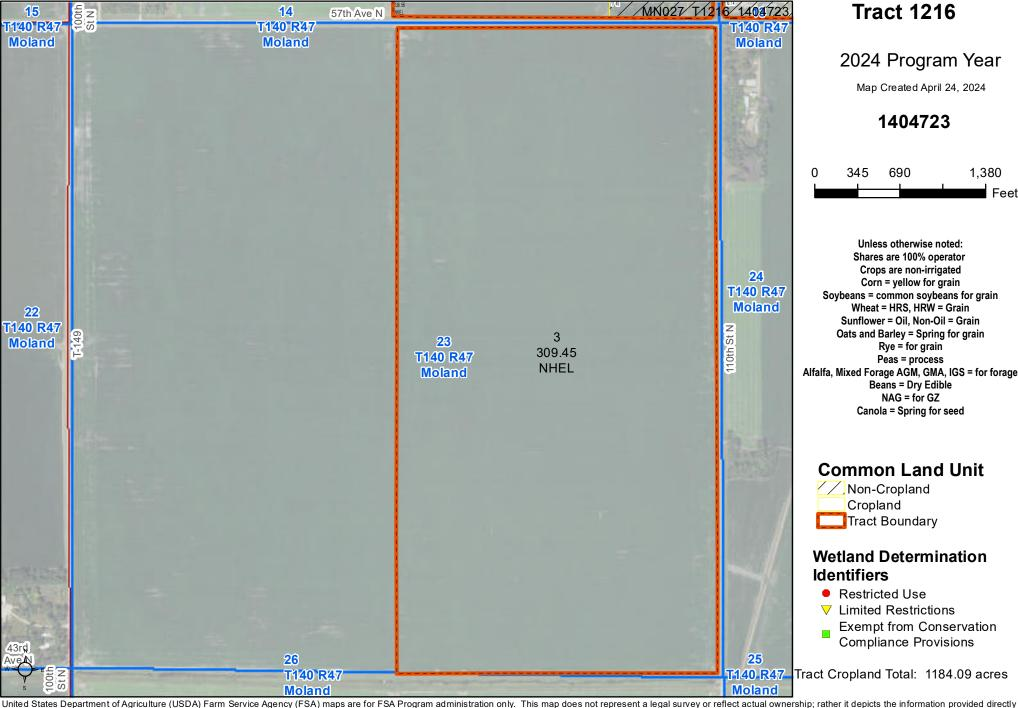
Map Created April 24, 2024



Shares are 100% operator Crops are non-irrigated Corn = yellow for grain Soybeans = common soybeans for grain Wheat = HRS, HRW = Grain Sunflower = Oil, Non-Oil = Grain Oats and Barley = Spring for grain Rye = for grain Peas = process Alfalfa, Mixed Forage AGM, GMA, IGS = for forage Beans = Dry Edible

Common Land Unit

Compliance Provisions



MINNESOTA CLAY

Form: FSA-156EZ

USDA United States Department of Agriculture Farm Service Agency

Abbreviated 156 Farm Record

FARM: 881

Prepared: 10/23/24 8:25 AM CST

Crop Year: 2025

See Page 3 for non-discriminatory Statements.

Operator Name :

CRP Contract Number(s) : None
Recon ID : None
Transferred From : None
ARCPLC G/I/F Eligibility : Eligible

	Farm Land Data								
Farmland	Cropland	DCP Cropland	WBP	EWP	WRP	GRP	Sugarcane	Farm Status	Number Of Tracts
1,810.99	1,783.19	1,783.19	0.00	0.00	0.00	0.00	0.0	Active	3
State Conservation	Other Conservation	Effective DCP	Cropland	Double (Cropped	CRP	MPL	DCP Ag.Rel. Activity	SOD
0.00	0.00	1,783.	19	0.	00	0.00	0.00	0.00	0.00

Crop Election Choice						
ARC Individual	ARC County	Price Loss Coverage				
None	CORN, SOYBN	None				

DCP Crop Data						
Crop Name	Base Acres	HIP				
Corn	508.84	0.00	143	0		
Soybeans	619.16	0.00	34	0		

TOTAL 1,128.00 0.00

NOTES

Tract Number : 1032

 Description
 : W 1 MOLAND

 FSA Physical Location
 : MINNESOTA/CLAY

 ANSI Physical Location
 : MINNESOTA/CLAY

BIA Unit Range Number :

HEL Status : NHEL: No agricultural commodity planted on undetermined fields

Wetland Status : Tract does not contain a wetland

WL Violations : None

Owners : GROVER FARMS INC

Other Producers : None Recon ID : None

Tract Land Data							
Farm Land	Cropland	DCP Cropland	WBP	EWP	WRP	GRP	Sugarcane
287.96	287.70	287.70	0.00	0.00	0.00	0.00	0.0

MINNESOTA CLAY

Form: FSA-156EZ

USDA United States Department of Agriculture Farm Service Agency

Abbreviated 156 Farm Record

FARM: 881

Prepared: 10/23/24 8:25 AM CST

Crop Year: 2025

Tract 1032 Continued ...

State Conservation	Other Conservation	Effective DCP Cropland	Double Cropped	CRP	MPL	DCP Ag. Rel Activity	SOD
0.00	0.00	287.70	0.00	0.00	0.00	0.00	0.00

DCP Crop Data						
Crop Name	ame Base Acres CCC-505 CRP Reduction Acres PLC Yield					
Corn	82.08	0.00	143			
Soybeans	99.87	0.00	34			

TOTAL 181.95 0.00

NOTES

Tract Number : 1215

Description: N 22 MOLANDFSA Physical Location: MINNESOTA/CLAYANSI Physical Location: MINNESOTA/CLAY

BIA Unit Range Number

HEL Status : NHEL: No agricultural commodity planted on undetermined fields

Wetland Status : Tract does not contain a wetland

WL Violations : None

Owners : GROVER FARMS INC

Other Producers : None Recon ID : None

Tract Land Data							
Farm Land	Cropland	DCP Cropland	WBP	EWP	WRP	GRP	Sugarcane
311.40	311.40	311.40	0.00	0.00	0.00	0.00	0.0
State Conservation	Other Conservation	Effective DCP Cropland	Double Cropped	CRP	MPL	DCP Ag. Rel Activity	SOD
0.00	0.00	311.40	0.00	0.00	0.00	0.00	0.00

DCP Crop Data						
Crop Name	Base Acres	CCC-505 CRP Reduction Acres	PLC Yield			
Corn	88.84	0.00	143			
Soybeans	108.11	0.00	34			

TOTAL 196.95 0.00

NOTES

MINNESOTA CLAY

Form: FSA-156EZ

USDA United States Department of Agriculture Farm Service Agency

Abbreviated 156 Farm Record

FARM: 881

Prepared: 10/23/24 8:25 AM CST

Crop Year: 2025

Tract Number : 1216

Description : SEC 13;E 14;E 23 MOLAND

FSA Physical Location : MINNESOTA/CLAY

ANSI Physical Location : MINNESOTA/CLAY

BIA Unit Range Number :

HEL Status : NHEL: No agricultural commodity planted on undetermined fields

Wetland Status : Tract does not contain a wetland

WL Violations : None

Owners : GROVER FARMS INC

Other Producers : None Recon ID : None

Tract Land Data							
Farm Land	Cropland	DCP Cropland	WBP	EWP	WRP	GRP	Sugarcane
1,211.63	1,184.09	1,184.09	0.00	0.00	0.00	0.00	0.0
State Conservation	Other Conservation	Effective DCP Cropland	Double Cropped	CRP	MPL	DCP Ag. Rel Activity	SOD
0.00	0.00	1,184.09	0.00	0.00	0.00	0.00	0.00

DCP Crop Data						
Crop Name	Base Acres CCC-505 CRP Reduction Acres PLC Yield					
Corn	337.92	0.00	143			
Soybeans	411.18	0.00	34			

TOTAL 749.10 0.00

NOTES

In accordance with Federal civil rights law and U.S. Department of Agriculture (USDA) civil rights regulations and policies, the USDA, its Agencies, offices, and employees, and institutions participating in or administering USDA programs are prohibited from discriminating based on race, color, national origin, religion, sex, gender identity (including gender expression), sexual orientation, disability, age, marital status, family/parental status, income derived from a public assistance program, political beliefs, or reprisal or retaliation for prior civil rights activity, in any program or activity conducted or funded by USDA (not all bases apply to all programs). Remedies and complaint filing deadlines vary by program or incident.

Persons with disabilities who require alternative means of communication for program information (e.g., Braille, large print, audiotape, American Sign Language, etc.) should contact the responsible Agency or USDA's TARGET Center at (202) 720-2600 (voice and TTY) or contact USDA through the Federal Relay Service at (800) 877-8339. Additionally, program information may be made available in languages other than English.

To file a program discrimination complaint, complete the USDA Program Discrimination Complaint Form, AD-3027, found online at http://www.ascr.usda.gov/complaint-filing_cust.html and at any USDA office or write a letter addressed to USDA and provide in the letter all of the information requested in the form. To request a copy of the complaint form, call (866) 632-9992. Submit your completed form or letter to USDA by: (1) mail: U.S. Department of Agriculture Office of the Assistant Secretary for Civil Rights 1400 Independence Avenue, SW Washington, D.C. 20250-9410; (2) fax: (202) 690-7442; or (3) e-mail: program.intake@usda.gov. USDA is an equal opportunity provider, employer, and lender.